

CEDAR PLAZA

3630 - 3680 S Cedar Street / 3635 S Lawrence Street, Tacoma, WA 98409

Jack Rosen

425.289.2221 jack@rosenharbottle.com



TACOMA INDUSTRIAL & RETAIL/OFFICE SPACES

1,200 SF - 5,400 SF Available \$17.50 - \$21.00/SF, Gross

PROPERTY DETAILS:

- Near Tacoma Mall and retail/restaurant amenities
- Neighboring anchor retailers include: Ross,
 Guitar Center, Michael's, McDonald's, Costco, & more
- Ample parking
- Quick access to I-5 and Highway-16
- Pylon signage available



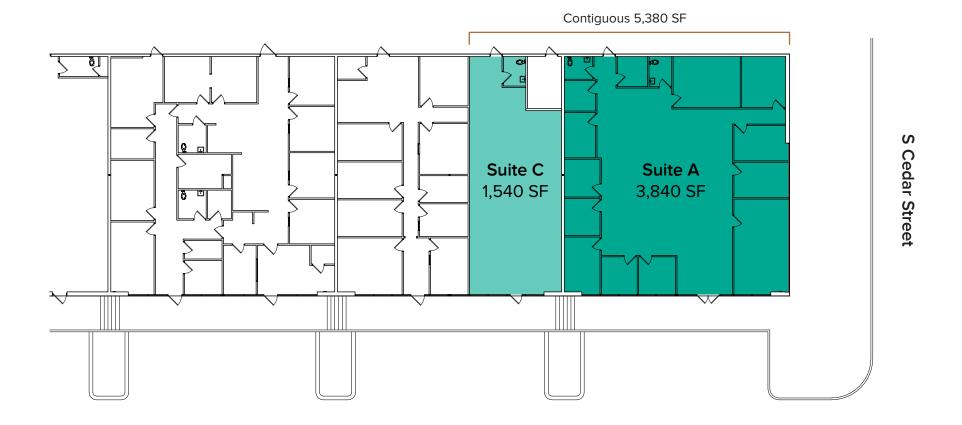






BUILDING A (3630)

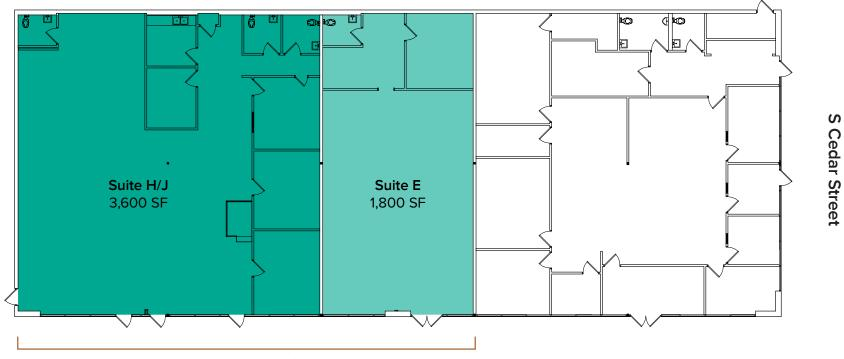
Suite	Square Feet	Rate	Notes
А	3,840 SF - 5,380 SF	\$21.00/SF, Gross	Endcap space with retail frontage on S Cedar Street. Suite includes open work area, several private offices, and 2 restrooms. Contiguous with Suite C for a total of 5,380 SF. Available now.
С	1,540 SF - 5,380 SF	\$21.00/SF, Gross	Retail/Office space with open work area and 1 restroom. Contiguous with Suite A for a total of 5,380 SF. Available 4/1/2023.





BUILDING B (3680)

Suite	Square Feet	Rate	Notes
Е	1,800 SF - 5,400 SF	\$21.00/SF, Gross	Retail/Office space with frontage on S Cedar Street. Space includes open work area and 1 restroom. Contiguous with Suite H/J for a total of 5,400 SF. Available now.
H/J	3,600 SF - 5,400 SF	\$21.00/SF, Gross	Endcap retail/office space with open work area, private rooms, break room with kitchenette, and 3 restrooms. Contiguous with Suite E for a total of 5,400 SF. Available 4/1/2023.

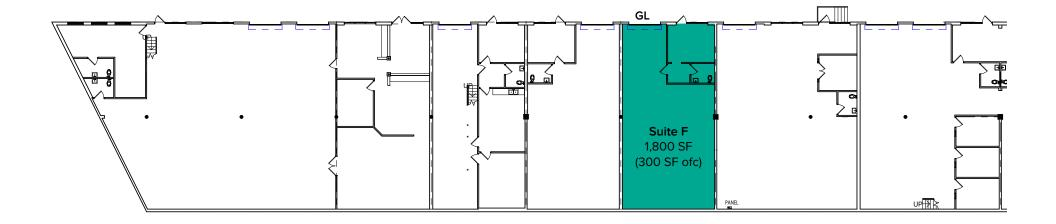


Contiguous 5,400 SF



BUILDING D (3635) LOWER LEVEL FLOOR PLAN

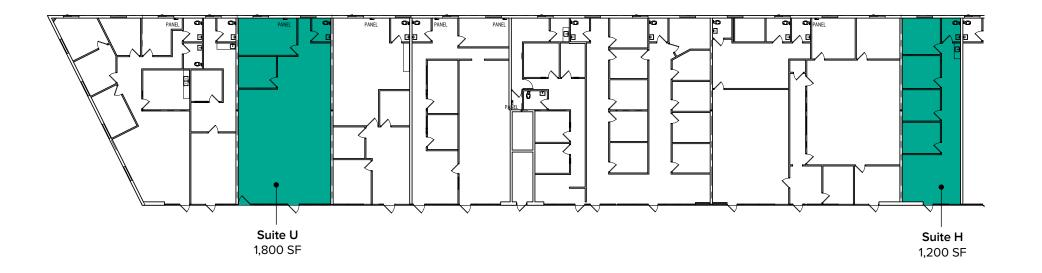
Suite	Square Feet	Rate	Notes
F	1,800 SF (300 SF ofc)	\$17.50/SF, Gross	Warehouse space with office area, 1 restroom, and 1 grade-level loading door. Available now.





BUILDING D (3640) TOP LEVEL FLOOR PLAN

Suite	Square Feet	Rate	Notes
Н	1,200 SF	\$21.00/SF, Gross	Retail/Office space with open work area, 4 private rooms, and 1 restroom. Available 3/1/2023.
U	1,800 SF	\$21.00/SF, Gross	Retail/Office space with open work area, 2 private rooms, and 1 restroom. Available 4/1/2023.





SITE PLAN





LOCATION MAP

